

Major Road:REYNOLDS RDMinor Road:BORDEN STMunicipality:District of Saanich

File Name: Reynolds Rd and Borden St - October 2023.xlsx

**Location #:** TIN000818 **Count ID:** 2023077

**Date:** October 12, 2023

**Day-of-week:** Thursday

Intersection Type: 3-leg Signalized: No

Weather: Sunny, 16°

Vehicle Classification: Car, Trucks, Pedestrian, Bikes

Time of Day	Start	End	Duration
AM	07:30	09:30	02:00
MD	-	-	-
PM	14:00	18:00	04:00
Total	07:30	18:00	06:00

#### **Notes**

#### Comments

Thu Oct 12, 2023 Full Length (7:30 AM-9:30 AM, 2 PM-6 PM) All Classes (Motorcycles, Lights, Single-Unit Trucks, Articulated Trucks, Buses, Pedestrians, Bicycles on Road, Bicycles on Crosswalk)

All Movements

ID: 1123814, Location: 48.466638, -123.360049, Site Code: TIN000818



### McElhanney

Provided by: McElhanney Kamloops 710 Laval Crescent, Kamloops, BC, V2C5P3, CA

-	In -						I						l						l					-	
Leg	Reynol						Reynol						Drivew						Borden						
Direction	Eastbo					70 - Tu	Westbo					75 - Tu	Northbo					75 - 14:	Southbo					n 10	
Time	L	T		U		Ped*	L	T		U	App			T		U	App	Ped*	L	T	R	U		Ped*	
2023-10-12 7:30AM	_	14	0		30	0	0	55	22	0	77	2	0	0	0	0	0	1	12	0	26	0	38	1	14
7:45AN	_	15	0		41	0		78	12	0	90	1	0	0	0	0	0	2	4	0	31	0	35	2	10
Hourly Tota		29	0		71	0		133	34	0	167	3	0	0	0		0	3	16	0	57	0	73	3	3
8:00AN	+	30	0		54	0	_	93	20	0	113	5	0	0	0	0	0	5	7	0	30	0	37	9	2
8:15AM	I 42	24	0	0	66	0	0	81	31	0	112	16	0	0	1	0	1	17	14	0	33	0	47	4	2
8:30AM	I 41	29	0	0	70	0	0	78	49	0	127	24	0	0	0	0	0	21	13	0	59	0	72	34	2
8:45AN	I 23	23	0	0	46	0	0	78	23	0	101	10	0	0	0	0	0	10	14	1	40	0	55	6	2
Hourly Tota	l 130	106	0	0	236	0	0	330	123	0	453	55	0	0	1	0	1	53	48	1	162	0	211	53	9
9:00AM	I 14	25	0	0	39	1	0	59	16	0	75	3	0	0	0	0	0	4	9	0	26	0	35	8	1
9:15AM	I 17	22	0	0	39	0	0	56	19	0	75	1	0	0	0	0	0	1	9	0	39	0	48	4	1
Hourly Tota	l 31	47	0	0	78	1	0	115	35	0	150	4	0	0	0	0	0	5	18	0	65	0	83	12	3
2:00PM	1 18	24	0	0	42	0	0	83	15	0	98	1	1	0	0	0	1	2	12	0	25	0	37	2	1
2:15PM	1 27	19	0	0	46	1	0	74	17	0	91	2	0	0	1	0	1	4	7	0	30	0	37	3	1
2:30PM	1 22	17	0	0	39	0	0	82	13	0	95	1	0	0	0	0	0	2	16	0	47	0	63	2	1
2:45PM	1 34	25	0	0	59	0	0	78	23	0	101	0	0	0	0	0	0	0	13	0	48	0	61	2	2
Hourly Tota	l 101	85	0	0	186	1	0	317	68	0	385	4	1	0	1	0	2	8	48	0	150	0	198	9	7
3:00PM	1 19	27	0	0	46	0	1	108	23	0	132	72	0	0	0	0	0	48	14	0	44	0	58	15	2
3:15PM	1 24	36	1	0	61	0	0	103	28	0	131	13	0	0	0	0	0	13	28	0	61	0	89	7	2
3:30PM	_	29	0	0	46	0	0	95	27	0	122	3	0	0	0	0	0	5	18	0	40	0	58	6	
3:45PM	+	27	0		49	0	_	107	27	0	134	2	0	0	0	0	0	8	13	0	45	0	58	2	
Hourly Tota		119	1		202	0		413	105	0	519	90	0	0	0		0	74	73	0	190	0	263	30	9
4:00PM	_	40	0		64	0		93	22	0	115	2	1	0	0	0	1	1	17	0	50	0	67	1	
4:15PM	+	27	0		54	0	_	73	29	0	102	6	0	0	0	0	0	6	14	0	45	0	59	8	2
4:30PM	+	33	0		65	1	0	77	13	0	90	1	0	0	0	0	0	6	20	0	50	0	70	2	
4:45PM	+	31	0		59	0	-	99	27	0	126	7	0	0	0	0	0	1	18	0	41	0	59	6	
Hourly Tota	_	131	0		242	1	0	342	91	0	433	16	1	0	0		1	14	69	0	186	0	255	17	9
5:00PM	_	35	1		76	0	0	99	17	0	116	3	0	0	0	0	0	2	11	0	32	0	43	2	2
5:15PM	_	30	0		59	0	_	72	19	0	91	12	0	0	0	0	0	6	6	0	39	0	45	7	1
	+																								
5:30PM	_	26	0		44	0	_	90	17	0	107	5	0	0	0	0	0	5	13	0	33	0	46	1	1
5:45PM	_	30	0		56	0	0	79	18	0	97	4	0	0	0	0	0	4	10	0	26	0	36	4	1
Hourly Tota	l 113	121	1	0	235	0		340	71	0	411	24	0	0	0	0	0	17	40	0	130	0	170	14	8
Tota		638		0	1250	3		1990	527	0	2518	196	2			0	4	174	312	1	940	0	1253	138	50
% Approach	1 48.8%	51.0%	0.2%	0%	-	-	0% 2	79.0%	20.9% (	)%	-	-	50.0% (	)% 5	50.0% (	0%	-	-	24.9%	0.1%	75.0% (	0%	-	-	
% Tota	l 12.1%	12.7%	0%	0%	24.9%	-	0% 3	39.6%	10.5% (	)% !	50.1%	-	0% (	)%	0% (	0%	0.1%	-	6.2%	0%	18.7% (	0% 2	24.9%	-	
Motorcycles	0	7	0	0	7	-	0	13	1	0	14	-	0	0	0	0	0	-	2	0	4	0	6	-	
% Motorcycles	s 0%	1.1%	0%	0%	0.6%	-	0%	0.7%	0.2% (	)%	0.6%	-	0% (	)%	0% (	0%	0%	-	0.6%	0%	0.4% (	0%	0.5%	-	0.5
Lights	590	610	2	0	1202	-	1	1921	490	0	2412	-	2	0	2	0	4	-	283	1	899	0	1183	-	48
% Lights	96.7%	95.6%	100%	0%	96.2%	-	100% 9	96.5%	93.0% (	)% 9	95.8%	-	100% (	)%	100% (	0%	100%	-	90.7% 1	100%	95.6% (	0% 9	94.4%	-	95.5
Single-Unit Trucks	12	6	0	0	18	-	0	24	9	0	33	-	0	0	0	0	0	-	3	0	16	0	19	-	
% Single-Unit Trucks	2.0%	0.9%	0%	0%	1.4%	-	0%	1.2%	1.7% (	)%	1.3%	-	0% (	)%	0% (	0%	0%	-	1.0%	0%	1.7%	0%	1.5%	-	1.4
Articulated Trucks	2	0	0	0	2	-	0	0	3	0	3	-	0	0	0	0	0	-	1	0	0	0	1	-	
% Articulated Trucks	0.3%	0%	0%	0%	0.2%	-	0%	0%	0.6% (	)%	0.1%	-	0% (	)%	0% (		0%	-	0.3%	0%	0% (	0%	0.1%	-	0.1
Buses	+			0	5	-	0	7	0		7	-		0		0	0	-	0	0	12		12	-	
% Buses		0.5%			0.4%	-	_	0.4%			0.3%	-	0% (		0% (		0%	-	0%		1.3% (			-	0.5
Bicycles on Road	+		0		16	_	0	25		0	49	_		0		0	0	_	23	0	9	0	32	-	
% Bicycles on Road				0%	1.3%	_	0%					_	0% (		0% (		0%		7.4%		1.0% (			_	1.9
Pedestrians	_	-		-	-	3	-	-		-	-	167		-		-	-	164	7.470	-		-	-	125	
% Pedestrians	_			_		100%	-			-		85.2%		-		-		94.3%	-			-		0.6%	
Bicycles on Crosswall						0	_			_	- 1	29	-			-	- :	10	-			-	- 5	13	_
	_															_		5.7%							_
% Bicycles on Crosswall	-	-	-	-	-	0%	-	-		-	- 1	14.8%	_	-	-	-	-	5./%	-	-		-	-	9.4%	_

<sup>\*</sup>Pedestrians and Bicycles on Crosswalk. L: Left, R: Right, T: Thru, U: U-Turn

Thu Oct 12, 2023

Full Length (7:30 AM-9:30 AM, 2 PM-6 PM) All Classes (Motorcycles, Lights, Single-Unit Trucks, Articulated Trucks, Buses, Pedestrians, Bicycles on Road, Bicycles on Crosswalk) All Movements

ID: 1123814, Location: 48.466638, -123.360049,

Site Code: TIN000818

Out: 2932

In: 1250

610

638 2

2

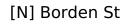
[W] Reynolds Rd

Total: 4182

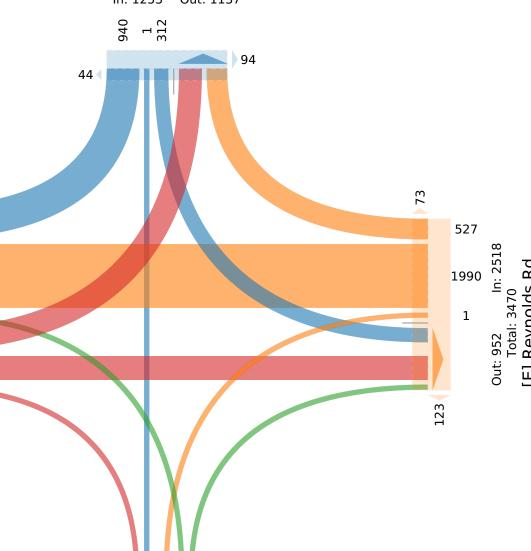


# McElhanney

Provided by: McElhanney Kamloops 710 Laval Crescent, Kamloops, BC, V2C5P3, CA



Total: 2390 In: 1253 Out: 1137



Out: 4 In: 4 Total: 8 [S] Driveway

87

Thu Oct 12, 2023 AM Peak (8 AM - 9 AM) All Classes (Motorcycles, Lights, Single-Unit Trucks, Articulated Trucks, Buses, Pedestrians, Bicycles on Road, Bicycles on Crosswalk) All Movements M

### McElhanney

Provided by: McElhanney Kamloops 710 Laval Crescent, Kamloops, BC, V2C5P3, CA

ID: 1123814, Location: 48.466638, -123.360049,

Site Code: TIN000818

Leg	Reynol	ds Rd				]	Reyn	olds F	Rd				Driv	eway	7				Borden	St					
Direction	Eastbou	ınd				h	West	bound					Nort	hbou	nd				Southbo	ound					
Time	L	Т	R	U	App Ped	*	L	T	R	U	App	Ped*	L	T	R	U	App	Ped*	L	T	R	U	App	Ped*	Int
2023-10-12 8:00AM	24	30	0	0	54	0	0	93	20	0	113	5	0	0	0	0	0	5	7	0	30	0	37	9	204
8:15AM	42	24	0	0	66	0	0	81	31	0	112	16	0	0	1	0	1	17	14	0	33	0	47	4	226
8:30AM	41	29	0	0	70	0	0	78	49	0	127	24	0	0	0	0	0	21	13	0	59	0	72	34	269
8:45AM	23	23	0	0	46	0	0	78	23	0	101	10	0	0	0	0	0	10	14	1	40	0	55	6	202
Total	130	106	0	0	236	0	0	330	123	0	453	55	0	0	1	0	1	53	48	1	162	0	211	53	901
% Approach	55.1%	44.9%	0%	0%	-	- (	0% 7	2.8%	27.2% C	)%	-	-	0% (	0% 1	00% (	)%	-	-	22.7%	0.5%	76.8%	0%	-	-	-
% Total	14.4%	11.8%	0%	0% <b>2</b>	6.2%	- (	0% 3	86.6%	13.7% 0	)% 5	50.3%	-	0% (	0% (	).1% (	)% (	0.1%	-	5.3%	0.1%	18.0%	0% 2	23.4%	-	-
PHF	0.780	0.883	-	- (	0.836	-	-	0.894	0.617	-	0.876	-	-	- 0	.250	- 0	.250	-	0.839	0.250	0.682	-	0.726	-	0.826
Motorcycles	0	0	0	0	0	-	0	1	0	0	1	-	0	0	0	0	0	-	0	0	0	0	0	-	1
% Motorcycles	0%	0%	0%	0%	0%	- (	0%	0.3%	0% 0	)%	0.2%	-	0% (	0%	0% (	)%	0%	-	0%	0%	0%	0%	0%	-	0.1%
Lights	127	104	0	0	231	-	0	320	115	0	435	-	0	0	1	0	1	-	46	1	154	0	201	-	868
% Lights	97.7%	98.1%	0%	0% <b>9</b>	7.9%	- (	0% 9	7.0%	93.5% 0	)% 9	96.0%	-	0% (	0% 1	00% (	)% <b>1</b>	.00%	-	95.8%	100%	95.1%	0% 9	95.3%	-	96.3%
Single-Unit Trucks	1	2	0	0	3	-	0	1	1	0	2	-	0	0	0	0	0	-	0	0	3	0	3	-	8
% Single-Unit Trucks	0.8%	1.9%	0%	0%	1.3%	- (	0%	0.3%	0.8%	)%	0.4%	-	0% (	0%	0% (	)%	0%	-	0%	0%	1.9%	0%	1.4%	-	0.9%
Articulated Trucks	0	0	0	0	0	-	0	0	0	0	0	-	0	0	0	0	0	-	1	0	0	0	1	-	1
% Articulated Trucks	0%	0%	0%	0%	0%	- (	0%	0%	0% C	)%	0%	-	0% (	0%	0% (	)%	0%	-	2.1%	0%	0%	0%	0.5%	-	0.1%
Buses	0	0	0	0	0	-	0	0	0	0	0	-	0	0	0	0	0	-	0	0	4	0	4	-	4
% Buses	0%	0%	0%	0%	0%	- (	0%	0%	0% C	)%	0%	-	0% (	0%	0% (	)%	0%	-	0%	0%	2.5%	0%	1.9%	-	0.4%
Bicycles on Road	2	0	0	0	2	-	0	8	7	0	15	-	0	0	0	0	0	-	1	0	1	0	2	-	19
% Bicycles on Road	1.5%	0%	0%	0%	0.8%	- (	0%	2.4%	5.7% 0	)%	3.3%	-	0% (	0%	0% (	)%	0%	-	2.1%	0%	0.6%	0%	0.9%	-	2.1%
Pedestrians	-	-	-	-	-	0	-	-	-	-	-	52	-	-	-	-	-	50	-	-	-	-	-	52	
% Pedestrians	-	-	-	-	-	-	-	-	-	-	- 9	94.5%	-	-	-	-	- 9	94.3%	-	-	-	-	- 9	8.1%	-
Bicycles on Crosswalk	-	-	-	-	-	0	-	-	-	-	-	3	-	-	-	-	-	3	-	-	-	-	-	1	
% Bicycles on Crosswalk	-	-	-	-	-	-	-	-	-	-	-	5.5%	-	-	-	-	-	5.7%	-	-	-	-	-	1.9%	-

<sup>\*</sup>Pedestrians and Bicycles on Crosswalk. L: Left, R: Right, T: Thru, U: U-Turn

Thu Oct 12, 2023

AM Peak (8 AM - 9 AM)

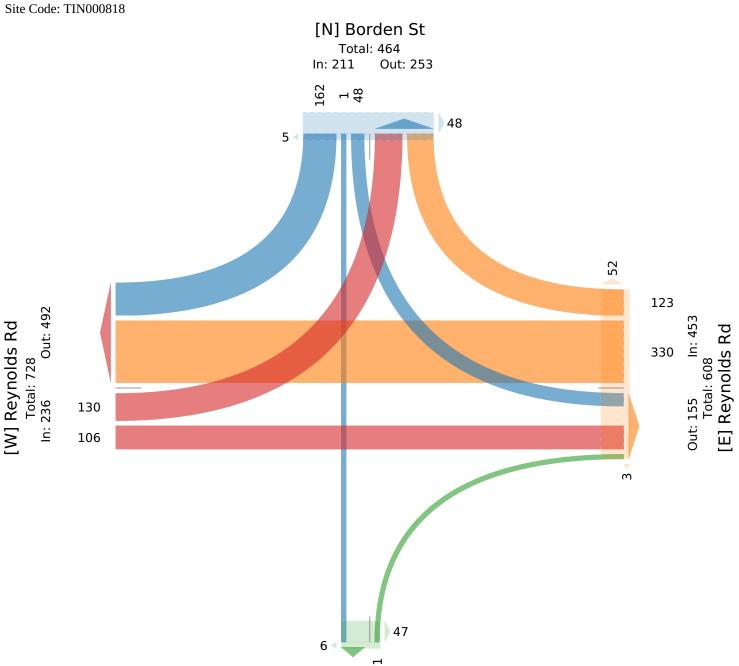
All Classes (Motorcycles, Lights, Single-Unit Trucks, Articulated Trucks, Buses, Pedestrians, Bicycles on Road, Bicycles on Crosswalk) All Movements

ID: 1123814, Location: 48.466638, -123.360049,



# McElhanney

Provided by: McElhanney Kamloops 710 Laval Crescent, Kamloops, BC, V2C5P3, CA



Out: 1 In: 1 Total: 2 [S] Driveway

Thu Oct 12, 2023 PM Peak (3:15 PM - 4:15 PM) - Overall Peak Hour All Classes (Motorcycles, Lights, Single-Unit Trucks, Articulated Trucks, Buses, Pedestrians, Bicycles on Road, Bicycles on Crosswalk) All Movements M

### McElhanney

Provided by: McElhanney Kamloops 710 Laval Crescent, Kamloops, BC, V2C5P3, CA

ID: 1123814, Location: 48.466638, -123.360049,

Site Code: TIN000818

Leg	Reynol	ds Rd					Rey	nolds F	Rd				Drivev	vay	,				Borden	St					
Direction	Eastbo	und					Wes	tbound	l				Northb	oui	nd				Southbo	ound					
Time	L	T	R	U	App P	ed*	L	T	R	U	App	Ped*	L	T	R	U	App	Ped*	L	T	R	U	App	Ped*	Int
2023-10-12 3:15PM	24	36	1	0	61	0	0	103	28	0	131	13	0	0	0	0	0	13	28	0	61	0	89	7	281
3:30PM	17	29	0	0	46	0	0	95	27	0	122	3	0	0	0	0	0	5	18	0	40	0	58	6	226
3:45PM	22	27	0	0	49	0	0	107	27	0	134	2	0	0	0	0	0	8	13	0	45	0	58	2	241
4:00PM	24	40	0	0	64	0	0	93	22	0	115	2	1	0	0	0	1	1	17	0	50	0	67	1	247
Total	87	132	1	0	220	0	0	398	104	0	502	20	1	0	0	0	1	27	76	0	196	0	272	16	995
% Approach	39.5%	60.0%	0.5%	0%	-	-	0%	79.3%	20.7%	0%	-	-	100%	0%	0%	0%	-	-	27.9% (	)% 7	2.1% (	0%	-	-	-
% Total	8.7%	13.3%	0.1%	0%:	22.1%	-	0% 4	40.0%	10.5%	0% 5	50.5%	-	0.1%	0%	0%	0%	0.1%	-	7.6% 0	)% 1	9.7% (	0% 2	27.3%	-	-
PHF	0.906	0.829	0.250	-	0.863	-	-	0.934	0.902	-	0.941	-	0.250	-	-	- (	).250	-	0.673	- (	0.818	-	0.774	-	0.886
Motorcycles	0	2	0	0	2	-	0	2	0	0	2	-	0	0	0	0	0	-	2	0	0	0	2	-	6
% Motorcycles	0%	1.5%	0%	0%	0.9%	-	0%	0.5%	0%	0%	0.4%	-	0%	0%	0%	0%	0%	-	2.6% (	)%	0% (	0%	0.7%	-	0.6%
Lights	82	122	1	0	205	-	0	386	94	0	480	-	1	0	0	0	1	-	67	0	190	0	257	-	943
% Lights	94.3%	92.4%	100%	0% 9	93.2%	-	0% 9	97.0%	90.4%	0% 9	95.6%	-	100%	0%	0%	0% 1	100%	-	88.2% (	)% 9	6.9% (	0% 9	94.5%	-	94.8%
Single-Unit Trucks	2	1	0	0	3	-	0	6	5	0	11	-	0	0	0	0	0	-	1	0	1	0	2	-	16
% Single-Unit Trucks	2.3%	0.8%	0%	0%	1.4%	-	0%	1.5%	4.8%	0%	2.2%	-	0%	0%	0%	0%	0%	-	1.3% (	)%	0.5% (	0%	0.7%	-	1.6%
Articulated Trucks	2	0	0	0	2	-	0	0	2	0	2	-	0	0	0	0	0	-	0	0	0	0	0	-	4
% Articulated Trucks	2.3%	0%	0%	0%	0.9%	-	0%	0%	1.9%	0%	0.4%	-	0%	0%	0%	0%	0%	-	0% 0	)%	0% (	0%	0%	-	0.4%
Buses	1	1	0	0	2	-	0	2	0	0	2	-	0	0	0	0	0	-	0	0	2	0	2	-	6
% Buses	1.1%	0.8%	0%	0%	0.9%	-	0%	0.5%	0%	0%	0.4%	-	0%	0%	0%	0%	0%	-	0% 0	)%	1.0% (	0%	0.7%	-	0.6%
Bicycles on Road	0	6	0	0	6	-	0	2	3	0	5	-	0	0	0	0	0	-	6	0	3	0	9	-	20
% Bicycles on Road	0%	4.5%	0%	0%	2.7%	-	0%	0.5%	2.9%	0%	1.0%	-	0%	0%	0%	0%	0%	-	7.9% (	)%	1.5% (	0%	3.3%	-	2.0%
Pedestrians	-	-	-	-	-	0	-	-	-	-	-	17	-	-	-	-	-	25	-	-	-	-	-	13	
% Pedestrians	-	-	-	-	-	-	-	-	-	-	-	85.0%	-	-	-	-	- 9	92.6%	-	-	-	-	- 8	1.3%	-
Bicycles on Crosswalk	-	-	-	-	-	0	-	-	-	-	-	3	-	-	-	-	-	2	-	-	-	-	-	3	
% Bicycles on Crosswalk	-	-	-	-	-	-	-	-	-	-	-	15.0%	-	-	-	-	-	7.4%	-	-	-	-	- 1	8.8%	-

<sup>\*</sup>Pedestrians and Bicycles on Crosswalk. L: Left, R: Right, T: Thru, U: U-Turn

Thu Oct 12, 2023

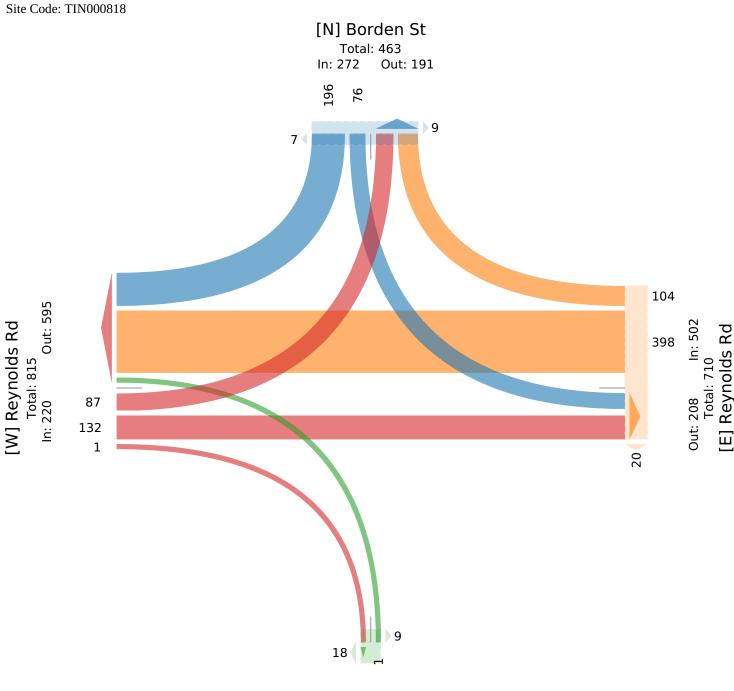
PM Peak (3:15 PM - 4:15 PM) - Overall Peak Hour All Classes (Motorcycles, Lights, Single-Unit Trucks, Articulated Trucks, Buses, Pedestrians, Bicycles on Road, Bicycles on Crosswalk) All Movements

ID: 1123814, Location: 48.466638, -123.360049,



# McElhanney

Provided by: McElhanney Kamloops 710 Laval Crescent, Kamloops, BC, V2C5P3, CA



Out: 1

In: 1

Total: 2 [S] Driveway